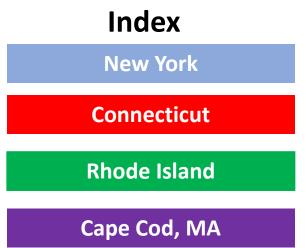
File name: Cruising Itineraries – MJA 2022

**Author: Marion Atwater** 

# Cruising Itineraries Anchorage & Yacht Club Information

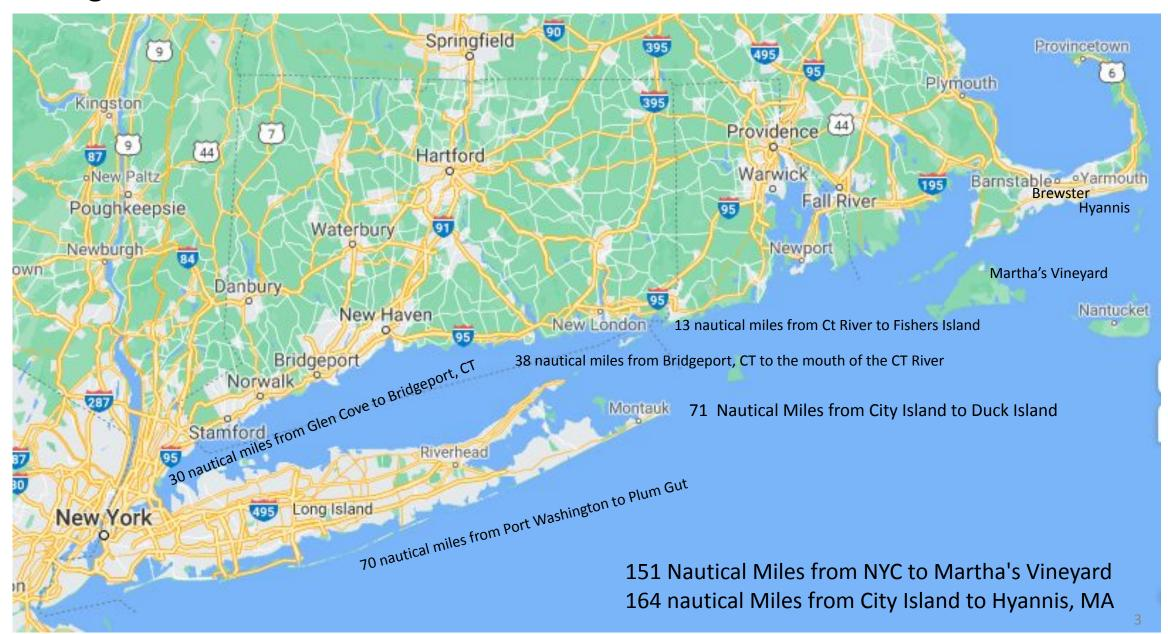


#### 2021 Itinerary - August Trip – 3 weeks

Harlem YC on City Island, 35 nm to Black Rock Yacht Club (mooring balls \$55 per night), 35 nm on to Dick Island in Westbrook, CT, safe, protected anchorage, dinner at Lenny & Joe's Fish Tails in town. 35 nm on to Watch Hill. Safe anchorage in protected harbor. Watch Hill YC has a nice restaurant and bar on the 3<sup>rd</sup> floor overlooking the harbor. Most men wore jackets. People at adjacent bar and the few outside tables were casually dressed. Traveled on to Port Judith, RI. Harbor of Refuge - a protected harbor on the ocean, but the depth is 24 feet so you need plenty of anchor line. Safer, quitter anchorages are available way up bay in Port Judith Pond. Ocean fog was also a big issue. Port Judith Pond is near Plato and Gardiner's islands. You have to stay in the channel and watch for shallows but had 0 feet of water.. We then sailed towards Woods Hole, MA on Cape Cod and dropped anchor in Hadley Harbor on the island just before the channel into Woods Hole. We took an orange mooring ball and our sister boat took a private ball without the attached dingy that means a boat is coming back soon. Beautiful, quiet anchorage. Next stop, Hyannis Port YC. The club has one guest mooring ball and a launch that stops early evening. No services on the water. The exclusive club building is a 10-15 minute walk up the road and we didn't attempt a visit. You need a dingy here. We then traveled to Stage Harbor near Chatham and had mooring balls from the Monomoy Yacht Club at about \$45 per night. We took the dingy up the creek and tied up at the Chatham dock. It's a short walk into town for dinner. Beautiful scenic harbor, but no real services at the YC. Water and pump put available at the Harbor Master office.. We returned to Hadley Harbor storm protection.

Note: In guidebook, page 21 – Info on pump out boat availability and hailing frequency

## **Cruising Area With Nautical Miles**





**Stonington: Dodson Brewer's** 

## **City Island**

#### **Harlem Yacht Club**

Launch Shack: 718-885-3078

Launch Mgr (Dave) Cell 914 882-2459

Hail on 72. Look for large green roof as a landmark.

Have gloves for the yucky mooring balls.

For dinner reservation call Anne Boothe,

914-497-4267

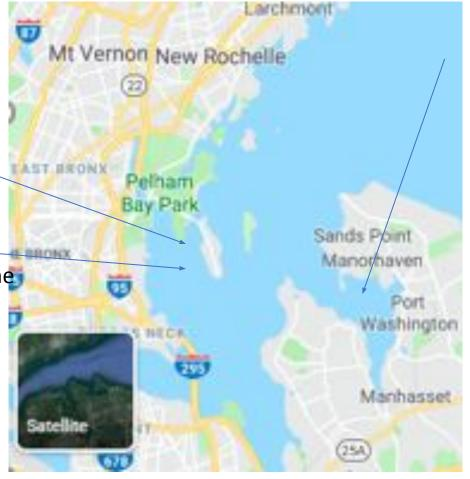
#### City Island Yacht Club 718-885-2487

Hail on channel 72 when close

Contact: Andrew. Avoid in rough weather, open to the

sound.

IGA on north end of City Island where you can buy forgotten items.



## HARLEM YACHT CLUB

#### Established 1883

#### Location

On the west side of City Island, at the top of Eastchester Bay. Our sheltered location makes HYC the perfect staging location for boats heading into LI Sound or down the East River to NY Harbor. We are within walking distance of a supermarket, laundry, several hardware stores, two sail lofts, outboard engine repair shops, and other businesses catering to the marine trade. Click here for directions.

#### Dockage and Moorings

Guest moorings up to 1000lbs available for visiting yachts. You may arrange for a mooring by emailing guest-moorings@hyc.org, by calling the launch house at 718-885-3235, or by hailing the launch operator. "Harlem Launch" monitors VHF 72 (see the launch hours below). Please do not anchor in the mooring field.

Overnight guest fee is \$35.00. Weekly rates are available upon request. Your fee covers a mooring, use of our launch service, dinghy dock and the club's facilities. Complimentary mooring for lunch or dinner guests during their meal. Fresh water and ice are available at the dock. There is a half hour limit for tie ups. Please check with the launch staff before approaching the docks to make sure the dock is free and the tide cycle will accommodate your draft.

#### Restaurant & Bar

The club has a full service restaurant and bar. Visiting yachts are welcome to join us for lunch, dinner, or a drink (proper attire required). The clubhouse is open Wednesday through Sunday. Hours vary during the season, <u>click here</u> for more information.

#### Locker Rooms

We have men's and women's locker rooms with shower facilities. Visiting yachts can obtain a combination for 24-hour access to the locker rooms from the launch operator upon arrival.

#### Internet Services

Wireless internet access (WiFi) to visiting yachts is free of charge Obtain the network name and password from the launch operator upon your arrival.

#### **RESTAURANT & BAR**

Harlem Yacht Club's restaurant is known for its award-winning chowders, homemade ice creams and eclectic cuisine. Whether it's a burger or a three-course meal, it's common opinion among locals that we have the best food on the Island!

Restaurant Menus and weekly specials are posted on the HYC Blog (select the "Dine" category). Indoor/Outdoor dining + dockside pickup are available. Reservations are encouraged. Contact Steward Anne Booth at 914-497-4267 or abcatering@gmail.com for more information.

HARLEM YACHT CLUB • 417 Hunter Ave, City Island NY 10464 • info@hyc.org

Lat. 40° 51′ 00″ N Lon. 73° 47′ 24″ W

VHF 72 • 718-885-3078

Excellent food and outside dining August 2021. A few black flies, so bring some bug spray. Indoor dining also available.

\$55 mooring balls.

## **Manhasset Bay**

Northshore Yacht Club

73 Orchard Beach Blvd, Port Washington, NY 11050,

Phone: (516) 883-9823

Manhassett Bay Yacht Club

455 Main St, Port Washington 516-767-2150

Port Washington Yacht Club

TEL. (516) 767-1614

One Yacht Club Drive. Port Washington, NY 11050

## 73 Orchard Beach Blvd, Port Washington, NY 11050, Phone: 516.883.9823 Radio: VHF Channel 78, Captain Vic Geryk — 516.883.9823

Beach Park & Pool

The Manhasset Bay pump out boat is available on Channel 9.

Radio: VHF Channel 78, Captain Vic Geryk — 516.883.9823 78A

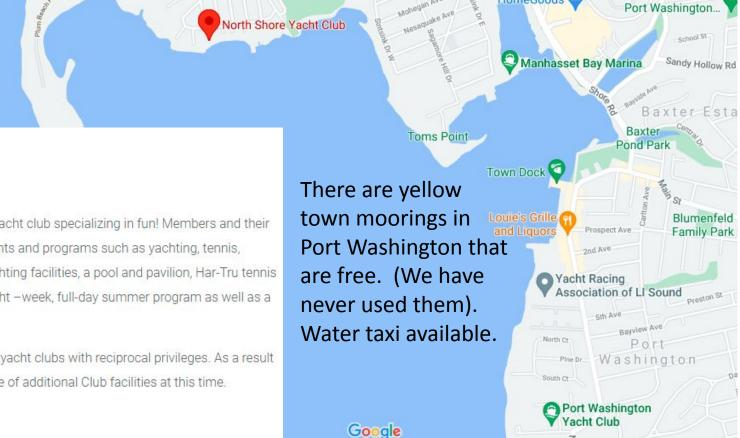
Manorhaven (

## Port Washington Yacht Club

Overlooking Manhasset Bay, the Port Washington Yacht Club is a traditional, family yacht club specializing in fun! Members and their guests enjoy spectacular water-view dining, along with an outstanding variety of events and programs such as yachting, tennis, platform tennis, swimming, and trapshooting. The club provides well-maintained yachting facilities, a pool and pavilion, Har-Tru tennis courts, and more. Junior programs at the Port Washington Yacht Club include an eight –week, full-day summer program as well as a wide variety of activities throughout the year.

**WATERFRONT:** Moorings are available to guests of club members and to members of yacht clubs with reciprocal privileges. As a result of required NYS COVID -19 Guidance capacity restrictions, we are unable to offer usage of additional Club facilities at this time.

GUEST MOORING FEE: Per Night: \$ 55.00

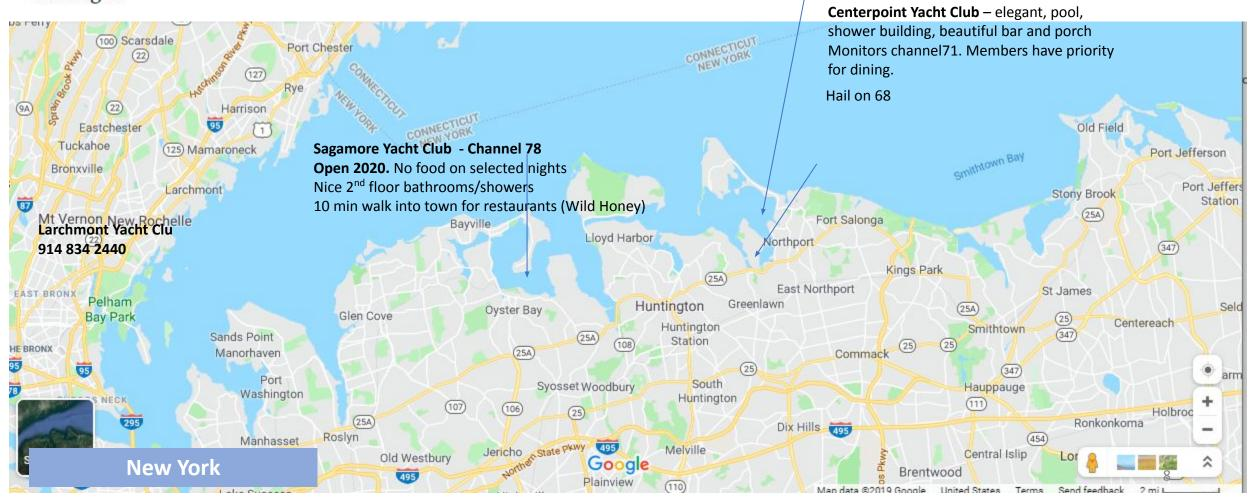


Lions Field

"PWYC Launch" on VHF Channel 74.

## **Long Island - Eastern North Shore**

Pump-out boats are available Thursday through Monday from 8 a.m. to 4 p.m. until the middle of November. The mounted pump at Town Dock is available 7 days a week, from 8 a.m. to midnight.



**Northport Yacht Club** 

Mooring balls available.

Nice outside dining. Rockin Fish in town is

631-261-7633

good.

## **Sagamore Yacht Club**

Address: Head of, Bay Ave, Oyster Bay, NY 11771

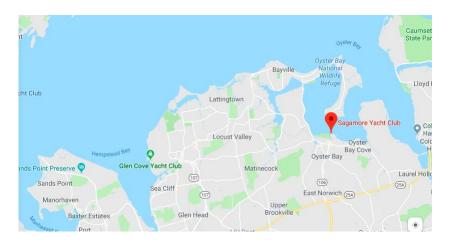
**Phone**: (516) 922-0555

VHF: CHANNEL 78A • TEL: 516.922.0555 LATITUDE N 40° 52.7' LONGITUDE W 73° 31.8'

No food on selected nights

Nice 2<sup>nd</sup> floor bathrooms/showers

10 min walk into town for restaurants (Wild Honey)



#### MAKE YOUR DINING RESERVATION ONLINE

Sagamore Yacht Club is a private club, dining is only permitted for members, their guests, and reciprocal yachtsmen with valid proof of membership.

Prefer online reservations. If you do not get an email receipt, send directly with: name, date and time to: <a href="mailto:sagamoreyc.dining@gmail.com">sagamoreyc.dining@gmail.com</a>

Overlooking one of the most beautiful and historic harbors on Long Island Sound, Sagamore Yacht Club is a traditional, family-oriented private yacht club offering a wide variety of activities throughout the year. Club members and their guests enjoy waterfront dining and many other activities that include regattas, fishing tournaments, skeet shooting, and numerous social events year round.

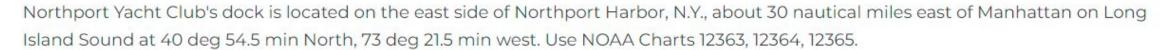
SYC maintains a complete waterfront facility that includes temporary tie-up facilities, guest moorings, and launch service. Our attractive Clubhouse offers sweeping views of Oyster Bay Harbor and includes 2 bars, meeting and entertainment areas, 2 fireplaces, and a second-floor lounge and connecting deck.

## **Long Island North Shore - Northport**

## **Northport Yacht Club**

A great place to get a mooring ball!





#### Moorings

Northport Yacht Club has reciprocal mooring privileges with other recognized yacht clubs. Mooring reservations may be made with the dock master at 631-261-7633 ext. 28. We monitor VHF Channel 71. You can also request a mooring by sending email to the dockmaster. Be sure to indicate the date requested and the size and depth of your vessel. Send mooring reservation requests to dockmaster@northportyachtclub.com

Output

Description:

#### Pump-Out

Northport Harbor provides a pump-out boat (Channel 9). A dockside pump-out facility is also available in Northport Harbor.



#### **CENTERPORT YACHT CLUB**

#### VISITOR INFORMATION

The Centerport Yacht Club welcomes visitors from other reciprocal yacht clubs to enjoy the beauty of our harbor and the comfort of our facilities. Corinthian visitors are welcome to use all facilities of the Club including the dining room, bar, bathhouse, swimming pool and dock.

#### **Visitor Rates:**

Centerport Yacht Club is a private club, and visitor access is available only to members of reciprocal yacht clubs. Our Transient Rate of \$60.00 per day includes a guest mooring and use of our waterfront, mooring field Wi-Fi, bathhouse, pool and clubhouse facilities.

#### Mooring Reservations:

Visitors on Corinthian yachts are urged to request a guest mooring prior to arrival. Please contact the <u>Dockmaster</u> at (631) 697-8691 to make a reservation.

#### Dock:

Use of the Centerport Yacht Club dock is subject to a 15-minute time limit for loading and off-loading. Water, electricity, and both block and cube ice are all available at the dock. (Please speak with our Dockmaster to address any special needs you might have.)

#### Location & Hailing Frequency:

The Centerport Yacht Club is located in Centerport, NY on the west side of Northport Harbor. The Harbor is just off Northport Bay, and you can find us at:

Latitude: 40°54.09'N Longitude: 073°21.55'W

**Driving Directions, Maps & Charts** 

VHF Channel 68

Binnacle Room and Porch: Neat Attire, Shoes/Sandals, No Bare Feet, No Bathing Suits In main dining room no shorts for men, need slacks and dress shirt

## **Shelter Island Yacht Club**

For mooring reservations, please email Tammi at office@siyc.com or call the SIYC office (631) 749-0888.

For information on availability, arriving yachts should hail the Shelter Island Yacht Club on **VHF Channel 74** when approaching the island

Beautiful club and island. Restaurant is very nice. High end, expensive experience!

#### **General Visitor Information**

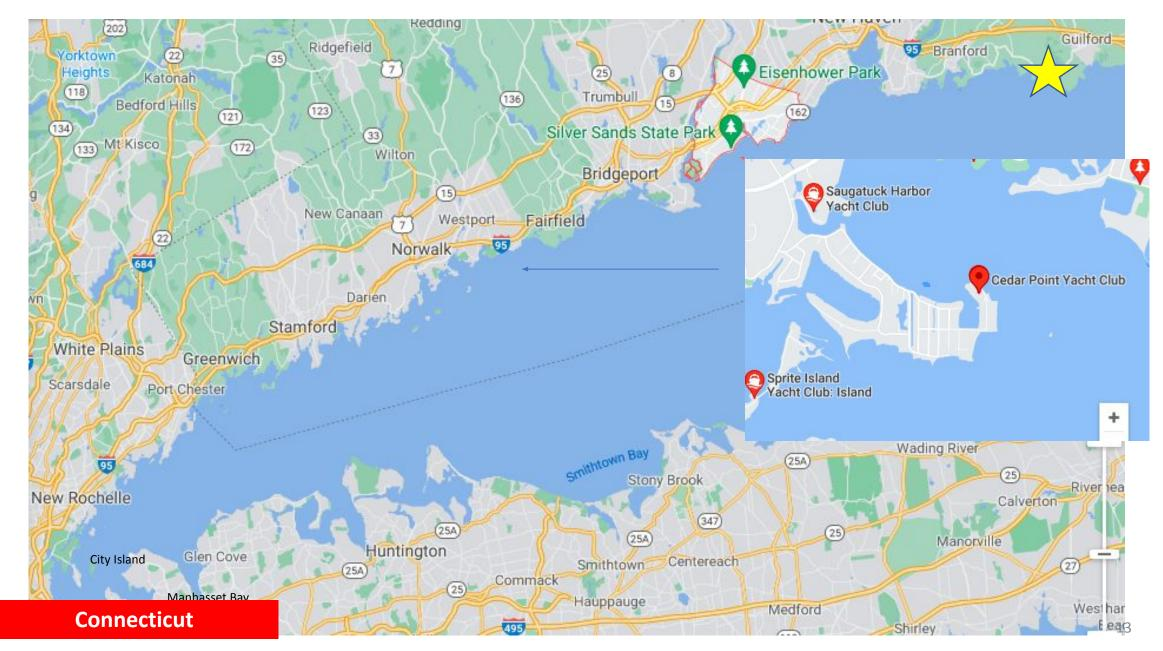
**GENERAL VISITOR INFORMATION** We extend to skippers and crews a cordial welcome to Shelter Island and the facilities of the Shelter Island Yacht Club. We hope you enjoy our club, our community and our beautiful island. You are invited to use our facilities, including moorings, dining room and shower. To visiting yachtsmen who are members of a recognized yacht club, the SIYC offers the use of its facilities for a period not to exceed one week. An extended stay (longer than three days) will be permitted to visiting yachtsman only once per season, and a visit of any duration will not be permitted more often than once per month. Checkout time is noon.

We require that visiting yachtsmen register at the desk, where they will be issued a guest card to be used in the bar and dining room facilities. Ultimately, dining, bar and moorings bills must be paid with a major credit card; we no longer bill through other clubs. SIYC accepts VISA, MasterCard or American Express as the only means of payment.

Visiting yachtsmen are urged to reserve a mooring in advance. For information on availability, arriving yachts should hail the Shelter Island Yacht Club on VHF Channel 74 when approaching the island. Launch service is available by calling on Channel 74 or by sounding three blasts and displaying a "T" flag. Dinghies may land on the inland side of the southwest floating docks.

- •General Club Information: 2018 LAUNCH HOURS: May 3 May 23Sunday through Thursday: 0800-1800
- •Friday & Saturday 0800-2200

## **Western Connecticut Coast – Norwalk Area Yacht Clubs**



## Cedar Point Yacht Club, Westport

## VISITING YACHTS

The club has a 130-slip basin and space in our drystall for 150 boats.

Cedar Point Yacht Club welcomes visiting yachts, including flotillas from other yacht clubs.

We have dock space and depths to 8' at Mean Low Water (MLW) in our well protected basin on a space-available basis and can usually accommodate cruises from other clubs on holiday weekends. Most slips have 30 amp electric service (a few have 50 amp) and fresh water hookups. Fees are \$4.00 per foot per night plus electric. Gasoline or diesel is available across the harbor entrance at Compo Basin. For planning purposes, a chart of the approach to CPYC can be found below.

Facilities for visitors include grills, beaches, playground, showers, and snack bar. Fine restaurants and shopping are nearby in Westport, CT.

Visiting yachts and organizers of club cruises should e-mail or call our Club Manager, Alicia Martorella Poole, at clubmanager@cedarpointyc.org or (203) 226-7411 for slip reservations. Upon arrival, contact the club staff on VHF channel 78 for slip assignments.

The focus is sailing. No pool or restaurant

Facilities include a clubhouse encircled by an upper deck veran and lawns affording spectacular views of the harbor and Long Island Sound. The clubhouse includes a snack bar, separate kitchen facilities, self service bar (no restaurant), and spacious shower areas. There is a large, covered pavilion adjacent to the clubhouse, grills for outdoor



Latitude: 41° 5′ 59.2792" or 41.05.59.1 N Longitude: -73° 22′ 3.6899" or 73.22.02.8 W Visiting yachts and organizers of club cruises should e-mail or call our Club Manager, Alicia Martorella Poole, at clubmanager@cedarpointyc.org or (203) 226-7411 for slip reservations. Upon arrival, contact the club staff on VHF channel 78 for slip assignments.

## Saugatuck Harbor Yacht Club

## VISITING BY SEA

#### DIRECTIONS FROM LONG ISLAND SOUND

We welcome visiting yachts and yacht clubs and can accommodate a wide range of vessels for transient dockage. Snugly situated in a well-protected hurricane hole off the Saugatuck River in Westport, the club offers dockage on our floating docks with 30 and 50 amp service for yachts up to 53'. Visiting yachtsmen are welcome to make use of the large pool and showers. A short drive or taxi ride away is the center of the Town of Westport with many shops and great places to enjoy a meal.

<u>Click here to Email SHYC</u> regarding dockage requests or call our Dock Office at (203) 454-3004. Dock Staff monitors Channel 71

Coming from the west leave red bell "24" to port and turn north to green 2.5 sec. flashing can "1" (Georges Rock) making sure to leave it to port to avoid Cockenoe (pron. Ko-kee-nee) Reef, thence to green flasher "3" (Bug Light).

Coming from the South, again, leave green 2.5 sec. flashing can "1" to port and head for green flasher "3" (Bug Light).

Coming from the East, head for the green flasher "3" (Bug Light). From the Bug Light pass between the first pair of river buoys, green can "5" and red nun "6". Slow speed to 5mph from this point on. Pass the Compo Marina channel and follow the green cans as they take you to the west side of the river where you will turn 90 degrees to starboard at red nun "16" (opposite Cedar Point Yacht Club). Give this nun and all the rest up the river a wide berth, staying to the west side of the channel. At red nun "20" enter the SHYC channel between the green and red buoys. Line up the burgee marker on the dock with another on land.

## Saugatuck Harbor Yacht Club

#### **ABOUT SHYC**

Saugatuck Harbor Yacht Club, located at the mouth of the Saugatuck River in Westport, Connecticut, was founded in 1959. The club has about 200 member families with 160 boats each having its own slip.

The split between sailboats and power boats is about even. Cruising, fishing and racing are the main on-water activities with a busy year-round entertainment schedule for the members. There are active youth, book and singing groups.

Situated in a residential area, Saugatuck Harbor Yacht Club has a peaceful ambience. Transient yachtsmen are welcome and may utilize the pool and barbecue areas that were completely renovated in 2015. Taxis are easily available to take visitors to any of the area's many great restaurants and entertainment attractions.

The main clubhouse was originally the carriage barn and stable for a large estate.

#### No restaurant?

### **GUEST RESERVATIONS**

In order to be considered for a guest slip reservation, you must be a member in good standing of a Reciprocal Yacht Club HERE that SHYC recognizes and provide proof of your membership card or a Letter of Introduction or be invited by a SHYC member. If you meet these criteria and are interested in a slip reservation, please fill out the form HERE. The Dock Master will contact you to confirm the reservation. For any questions, email the Dock Office at dockmaster@saugatuckharboryc.com, or call 203-454-3004.

If you have questions about membership please click here to send an email.

For all other questions, please email the Operations Manager, Lori Brasher, at shycadmin@saugatuckharboryc.com or call 203-227-3607.



## Visiting Yachtsmen

#### WELCOME

Pequot Yacht Club is situated in Southport Harbor at the mouth of the Mill River. Approaching our harbor and mooring field can be intimidating, and it is important that all vessels navigate within the federally marked channel. The first vessels moored just past the break wall are part of the town of Fairfield anchorage. All guests should proceed up the harbor toward the fuel dock and call our launch on VHF channel 69. All moored vessels in our anchorage are secured both fore and aft. Other than launch service we have a dinghy dock should visitors wish to use their own tender.

#### Mooring Reservations:

Contact the Marine Department Manager Travis Herman @ Therman@pequotyc.com Email is preferred.

For mooring reservation requests please provide the following for the Vessel(s): Name, Length, Draft, Arrival & Departure Dates, if you have stayed at PYC before.

For assistance while in the harbor please call the Waterfront Office 203.255.5740, ext. 14 or VHF 69

The charming village of Southport is within walking distance and includes a market, restaurants, pharmacy and shops. Click on the Visiting Yachtsman's Guide for mooring instructions, a list of club facilities, a map of the town and further information.

You may learn more about the local area by reading the article that was published in Coastal Connecticut Ma Highlighted destinations are all within a short walk from the Pequot Yacht Club.

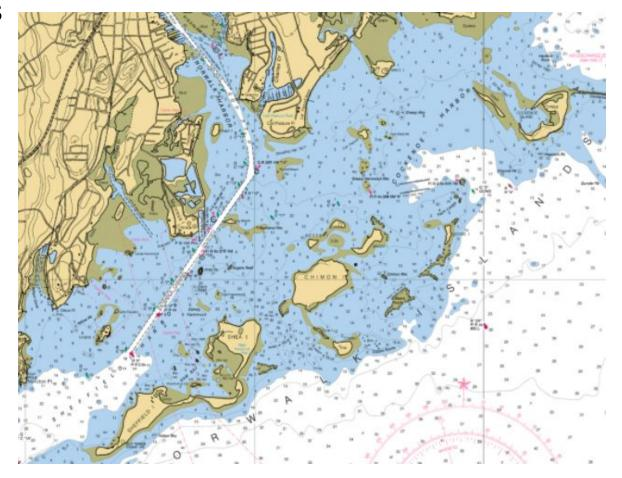
Please Contact the Marine Department Manager Travis Herman

@ Therman@pequotyc.com for any waterfront related assistance.



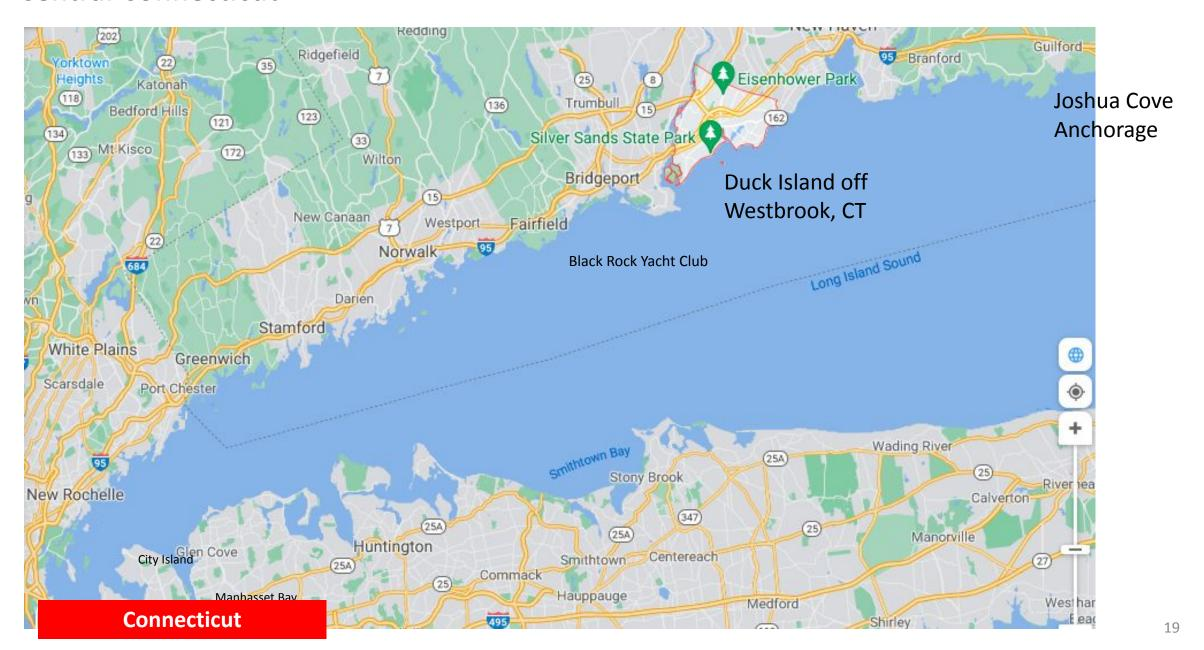
## Western Connecticut Coast Norwalk Islands Anchorage at Cockenoe Island

The Norwalk Islands are a chain of more than 25 islands amid partly submerged boulders, reefs and mudflats along a six-mile stretch and mostly about a mile off the coast of Norwalk, Connecticut, and southwest Westport, Connecticut, in Long Island Sound. Wikipedia



Cockenoe Island is the furthest east, with a long reef extending almost a mile to the east. Cockenoe (pronounced cock-kee-nee) has several spots to anchor. There is an inner harbor, which only has about 3-4 feet of water at low tide. Getting into the inner harbor is impossible at anything less than half tide, due to many shallow spots. Approach from south of the northern sand spit, or around the eastern reef and R "24" / G "1". The area north of the Island offers gradually increasing depths as you move further to the east. There is about 6-7 feet of water off the eastern end. Many people also anchor to the west of the sand spit, where there is over 7' of water, and good access to the beach.

## **Central Connecticut**



#### Black Rock Yacht Club - Pool, great showers, beautiful bar

Since 1926, our mission has been to preserve and enhance our Club's reputation and prestige by encouraging and supporting yachting and yacht racing; to offer athletic programs that build community, sportsmanship and team skills among members of all ages; and to foster a collegial dining and social environment.

At Black Rock Yacht Club, we pride ourselves in the ability to serve creative and delicious food with a view beyond compare, whether in the dining room, bar, or on one of the decks - you will always find the perfect spot to relax and enjoy.

BRYC is a private club. The facilities of the club are for the use of members and their guests. Dining is available to members and their guests, visiting yachtsmen, and reciprocal club members on a reservation basis.

Reservations for dinner are always requested. Reservation Number: 203 335-0587 ext. 1

Note: Rough mooring if rollers are coming in from the sound!

Email: waterfront@blackrockyc.org

**Phone:** 203-335-0587 x 15

Radio: VHF Channel 14 monitored by launch personnel





41 08.780 N 73 13.417 W

**Greg recommendation** 

Capt. John P. Rodriguez
Waterfront and Facilities manager
203-335-0587 ext. 11
waterfront@blackrockyc.org

Main Phone 203-335-0587

Restaurant Reservations 203-335-0587 (x 1)

Business Office 203-335-0587 (x 2)

Fax 203-368-1972

General Inquiries <u>info@blackrockyc.org</u>

Guest Mooring Reservations waterfront@blackrockyc.org

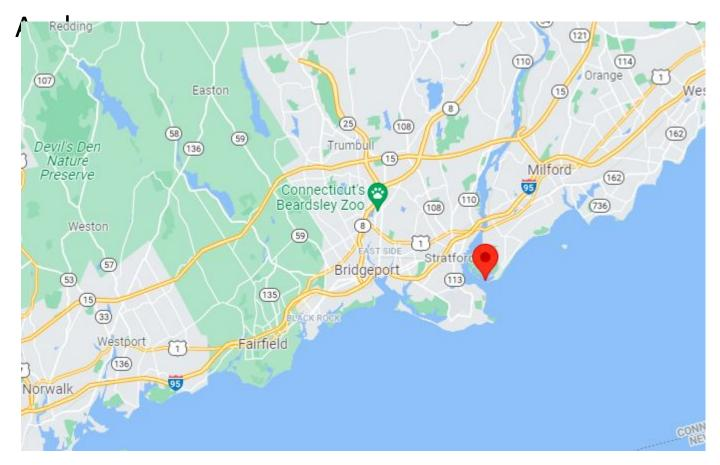
Club Billing Inquiries financemanager@blackrockyc.org

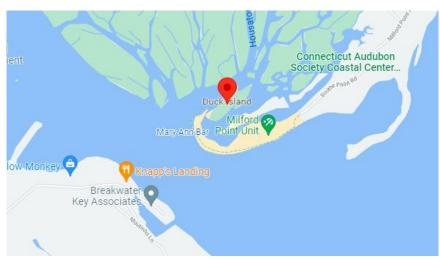
Member Services <u>memberservices@blackrockyc.org</u>

Membership Inquiries <u>membership@blackrockyc.org</u>

20

## **Central Connecticut Coast - Westbrook and Duck Island**





Duck Island Anchorage – two breakwaters on either side of the island provide excellent protection

## Lenny & Joe's Walkable from the Westbrook town dock

The secret of our success is simple. We serve only the freshest, highest quality seafood. No compromise. As we continue the tradition of serving the best, we have so many different menu options: broiled, baked, fried, sauteed, charbroiled, steamed seafood salads and chilled!



Connecticut

## **Eastern Connecticut Coast**

**Brewer Pilots Point Marina** Swimming pool, access to public beach, Westbrook, CT, p 178 pump out, gas

**Branford YC** 

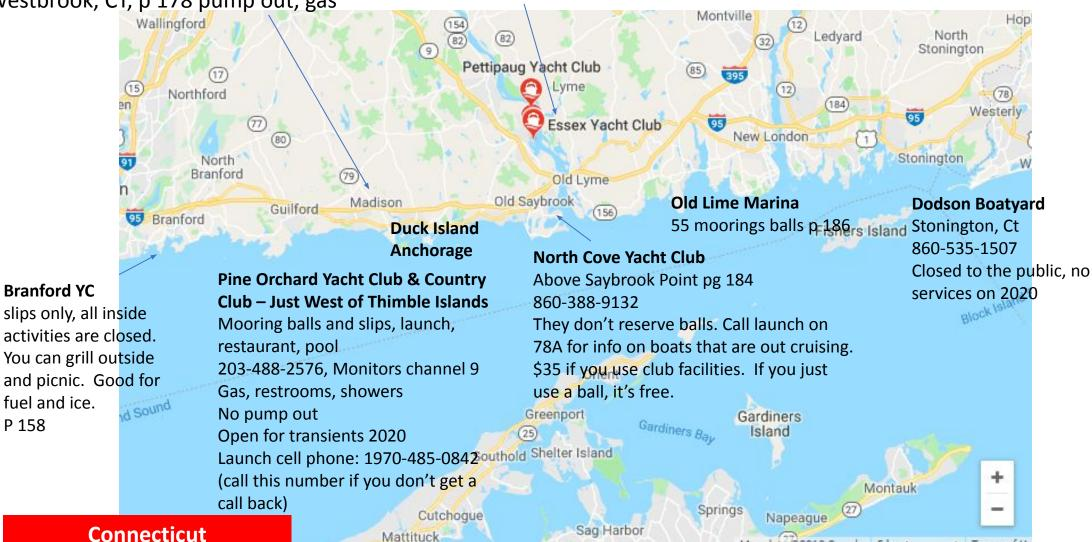
fuel and ice.

P 158

#### **Essex Yacht Club**

13 Novelty Ln, Essex, CT 06426, Phone: (860) 767-8121

Map data ©2019 Google 5 km L



## Duck Island Anchorage, east of Bridgeport in Westbrook, CT



Duck Island is the one of two islands in the Charles E. Wheeler Wildlife Management Area at the mouth of the Housatonic River. Two jetties extending from the island create a safe, calm anchorage. ¼ mile dingy ride into the town harbor and a 1/3 miles walk to Lenny and Joe's Fish Tail restaurant for great seafood.



## **Up the Connecticut River to Essex, Connecticut**

**Essex Ct Yacht Club** 

Address: 13 Novelty Ln, Essex, CT 06426

**Phone**: (860) 767-8121

Moorings

Daily: \$50 – Mooring field length limit is 50 feet

Daily: \$50 – Mooring field length limit is 50 feet

Slips

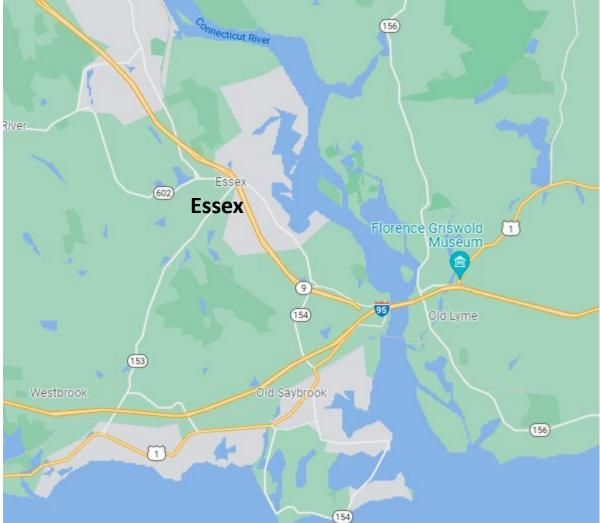
Daily: \$3.75 per linear foot of overall length

Dockage includes "L", "T", Bulkhead and Middle Cove Docks.

Non-member's dockage rate includes water and either one 50-ampere service or two 30-ampere services. Additional electricity is available for \$10/day/connection.

Safe harbor, lovely town. Stay at the Griswold Inn if you want to get off the water. The railroad bridge is called the Old Lyme Draw.





## **Up the Connecticut River to Essex, Connecticut**

## Old Saybrook - Old Lyme Bridge

Mile Marker: 3.4

Lat / Lon: N 41° 18.651' / W 072° 20.894'

Bridge Type: Bascule

Vertical Clearance (Closed): 19.00 ft.

Horizontal Clearance: 139.00 ft.

Schedule:

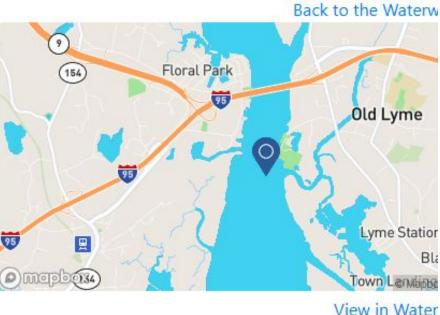
The draw of the AMTRAK Old Saybrook-Old Lyme Bridge, mile 3.4, shall be opened as soon as practicable for all non-commercial vessels that cannot pass under the closed draw, but in no case shall the delay be more than 20 minutes from the time the opening was requested.

Editor's Note: Bridge schedules are subject to temporary change due to repairs, maintenance, events, etc. Check the Waterway Explorer for possible nav alerts.

VHF Channel: 13

Comments:

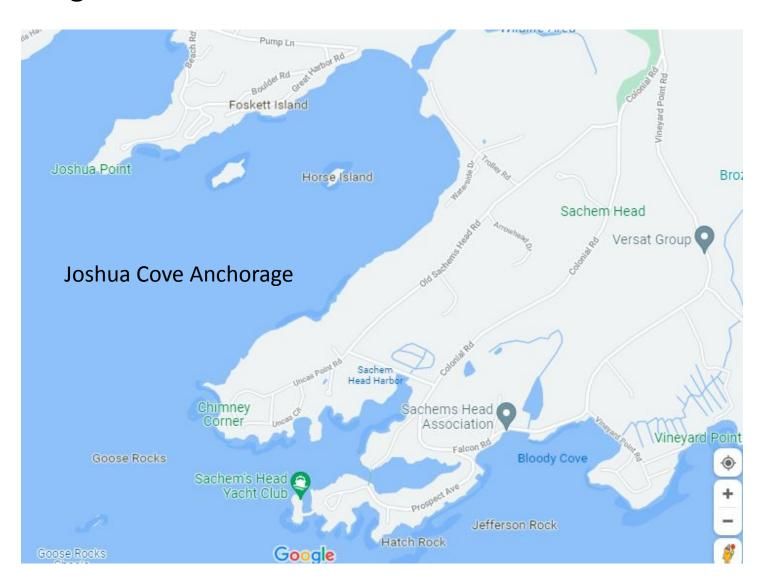
Note that the bridge answers to "Old Lyme Draw."



## **Eastern Connecticut Coast Guilford Area and Joshua Cove Anchorage**

Joshua Cove is a pretty anchorage, good for an overnight. Check out the shoreline for the Stonehenge on private land in Guilford.

This spot would be rough if you had rollers coming in from the south.



**Connecticut** 

## Eastern Connecticut - Branford, CT - Pine Orchard

## **Expensive! \$5 per foot per night**



A Transient with reciprocity has use of the Clubhouse and Pool; however, cannot access golf and tennis amenities. Reciprocal Club rules apply when staying at the Club.

A Transient without reciprocity can only access the Dock and its amenities.

To make a reservation as a transient, please contact the dock house.

#### Communication

To communicate with the Dock House from Long Island Sound, radio Channel 9.

#### Contact

If you have any further questions, please do not hesitate to email the Harbor

Master, <a href="mailto:pamos@poycc.org">pamos@poycc.org</a>
27

No pump out

Gas, restrooms, showers

Open for transients 2020

Launch cell phone: 1970-485-0842 (call this

number if you don't get a call back)

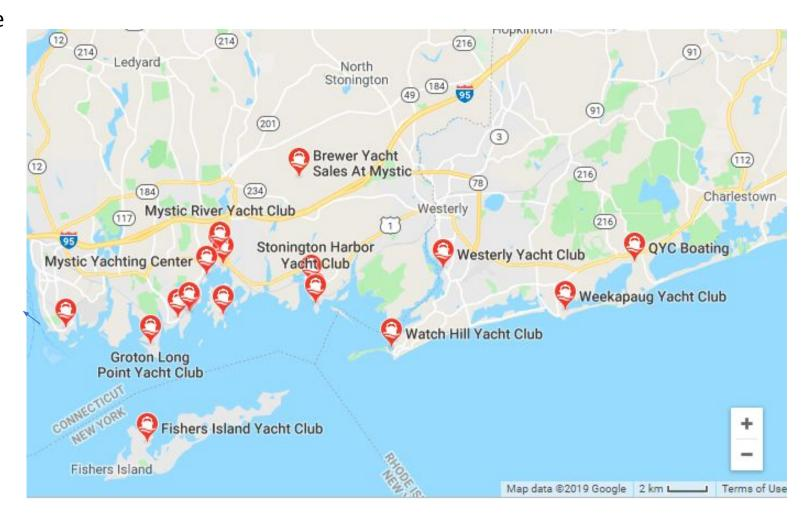
## **Eastern CT Shore - Stonington**

Stonington, CT can be crowded. Watch Hill is just up the coast and free anchorage is available.

Mooring balls in Stonington are available At:

#### **Dodson Boatyard**

Stonington, Ct 860-535-1507



Connecticut 28

#### Stonington Yacht Club - DOCKING: RATES & RESERVATIONS

As a guest of the Stonington Harbor Yacht Club, you have 24-hour access to our showers and laundry facilities. WIFI is available in the clubhouse. You are welcomed to enjoy our restaurant and bar where lunch and dinner are served in both our beautiful dining room or outside on the terrace.

**2019 DAILY RATES\*:** Member: \$1.50/foot / Non-member: \$3.50/foot // \*Excluding applicable taxes and fees. Reserve thru Dockwas or call 860 535 0012 Reservations are a MUST

**Reservations:** Reservations can be made on Dockwa! Please click the button below. You may also call us directly at 860.535.0012 to assist you with your reservation.

#### **AVAILABLE SERVICES**

Transient guests may take advantage of our dining room and bar located in the Clubhouse. **Reservations are a must.** Showers, laundry facilities and ice are also available.

Marine services along with several restaurants, boutiques, beaches and historical sites are a short walk from the docks.

A public access floating dinghy dock is located in the marina. There is no charge for tie-up during the day. Overnight tie-ups are not allowed.

#### CHECK-IN/CHECK-OUT

•Bed Check: start at 10:00am/10:30am-

Dockhands will knock on the door of your boat or give you a friendly reminder that you are to please vacate the dock no later than 11:00am.

•Check-in: 11:30 am

Please hail on the Stonington Harbor Yacht Club on VHS 78 or call directly at 860.535.0112 when approaching the harbor.

•Check-out: 11:00 am •LUNCH VISITORS-

If space is available, members and guests are welcome to tie up to the dock no more than 3 hours at no charge, so long as they are dining at SHYC.

•3 Hour Tie Limit (if space is available):

MEMBERS AND GUESTS: please note: Any vessel(s) that are tied to the dock for more than 3 hours will be charged a nights's fee/rate at the dock.

- •Spaces must be approved by office or dockhand in order to accommodate incoming reservations. Please understand that just because a space "looks"
- •like it is available, does not mean that it is.
- •Tie-Ups are only permitted on the 240 foot westface dock, running parallel to land.

All individual slips are privately owned- unauthorized boats will be removed and towed at owners expense.

#### **CANCELLATIONS**

If a cancellation is necessary, the request must be received 48 hours prior to the arrival date, otherwise one night's deposit will be forfeited.

## **Rhode Island**



Plenty of safe anchorage spots available in Watch Hill harbor. Fuel, pump out and water are ONLY available up the Pawtucket River. The Yacht Club has a nice restaurant and bar on the 3<sup>rd</sup> floor overlooking the harbor. Most men wore jackets. Adjacent bar and the few outside tables were casual.

## Watch Hill Yacht Club – Does not take mooring reservations

Call Launch on channel 10 when in the area to see if mooring balls are available. Rate: \$65 per night.

8/2021 – the club is taking reciprocals. We are welcome to come to the bar.

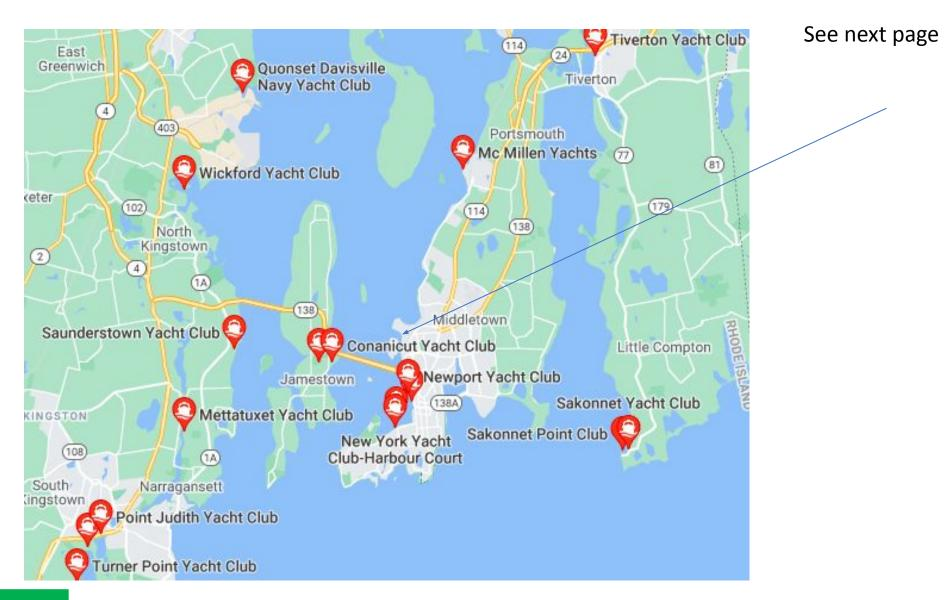
If having donner jackets are required for the men.




**Visiting Clubs:** WHYC is a member of Yachting Club of America and welcomes members from other participating reciprocal clubs, outside of a 25-mile radius from the Club. For 2021, Moorings, launch service, restrooms and dining is available for reciprocal clubs.

Check In: You may contact us for mooring assignment on VHF channel 10 as you enter the channel from Stonington, CT. Since we do not accept advanced reservations, boats requesting moorings should contact the Launch Office as soon as they enter the channel. Please use VHF channel 10.

## **Newport Area**



Rhode Island



HOME THE CLUB DINING & SOCIAL WATER

Conanicut Yacht Club

40 Bay View Drive, P.O. Box 257, Jamestown, RI 02835

t: 401-423-1424

office@conanicutyachtclub.org

## Transient Moorings

CYC has several moorings available for use by guests. Please contact the CYC office or launch driver for availability. The launch may be hailed on VHF CH. 72 during its hours of operation, which vary during the season. Please see the launch schedule **HERE**. Moorings are removed after Columbus Day.

#### Launch

July & August

Monday - Friday: 9 am - 9 pm

Weekends: 8 am - 9 pm

## Offers Reciprocity









Check-in after 02:00 PM Check-out before 11:00 AM

#### **About Conanicut Marine Services**

Located in Jamestown, RI (Conanicut Island) at the mouth of Narragansett Bay, Conanicut Marine Services Inc. (CMS) is known for its hospitality, excellent facilities, highly-trained technicians and nearby amenities. CMS is an ideal base for cruising the waters of Narragansett Bay, Block Island and the Elizabeth Islands or for racing around the Bay. Located in the center of the town, guests have easy access to several restaurants and the Conanicut Marine Ship's Store and Chandlery, located at 20 Narragansett Ave. The Ship's Store sells marine supplies, and the Gift Shop offers t-shirts, candles and gift items. Guests can enjoy a short walk to the grocery store and laundry facilities, or take the courtesy shuttle. Enjoy dining right in Jamestown or take a quick ride on the ferry to Newport— the Jamestown Newport Ferry departs right from One East Ferry Wharf, where Conanicut Marina is located.

Additional features: 480v, 3 Phase High-capacity moorings

To make your reservation, visit conanicutmarina.com, email our Dockmaster at dockmaster@conanicutmarina.com or stop in the Conanicut building at 1 East Ferry Wharf in Jamestown, R.I. All moorings include unlimited launch service, alongside pump-out, and inter-island parking shuttle.

Link to Launch Service Schedule

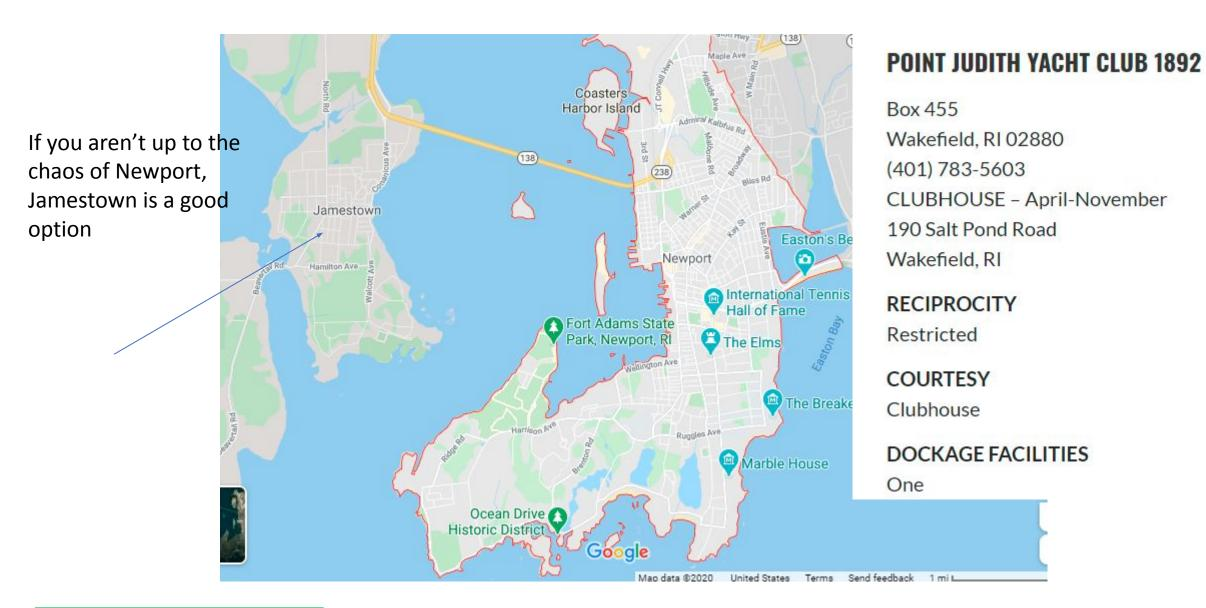
## **Booking Info**

2 night minimum for weekend reservations on dockage.

Fuel Dock Hours

Sentember 1st Sentember 15th Eveniday 8:00 AM 7:00 DM

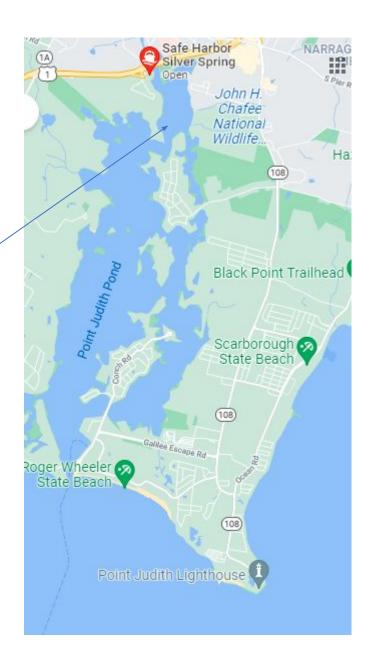
## Jamestown and Port Judith



## Port Judith Harbor of Safe Refuge and Port Judith Pond Anchorage

Harbor of Safe Refuge outside the channel into Point Judith Pond provides a sea wall and protected anchorage, but the depth is 24 feet. Quiet and pretty anchorages are available further north in Port Judith Pond.

Point Judith Pond is a shallow, four-mile-long salt body of water lying behind the barrier beaches and sand dunes that form Point Judith Harbor, which lies immediately west of Point Judith in Narragansett, Rhode Island at the southwestern tip of Narragansett Bay.



**Rhode Island** 

# **Port Judith Harbor of Safe Refuge**

## Port Judith Harbor-Breakwater

Location: Block Island Sound

Mile Marker: Breakwater

Lat / Lon: N 41° 21.360' / W 071° 30.460'

Depth: 20-25 ft Description:

Holding here is less than ideal as heavy patches of kelp foul the bottom. In addition to double-checking for a secure set, choose a spot well within the V, standing clear of vessels on course from the east entrance through the breakwater to the dredged channel (beginning at the west entrance) leading into Point Judith Pond.

Holding: Fair, Grass, Sand

Wind Protection: Open and exposed SW thru SE,

settled weather only

Wake Protection: Open and exposed SW thru SE,

settled weather only

## Port Judith Harbor – Plato Island

## Plato Island

**Location**: Block Island Sound **Mile Marker**: Pt. Judith Pond

Lat / Lon: N 41° 24.295' / W 071° 30.445'

Depth: 5-7 ft Description:

Plato and the adjacent islands are private; respect the privacy of the owner.

Holding:

Wind Protection:

**Current Flow:** 

Wake Protection:

Scenic Beauty:

Ease of Shopping:

Shore Access: Pet Friendly:

Cell Service:

WiFi:

Excellent, Mud

Somewhat exposed NE thru E

Somewhat exposed NE thru E

Back to the Waterway Explorer 1 Boater Review View in Waterway Explorer Suggest Updates Add A Review

We went around the island and anchored on the other side

# **Block Island**

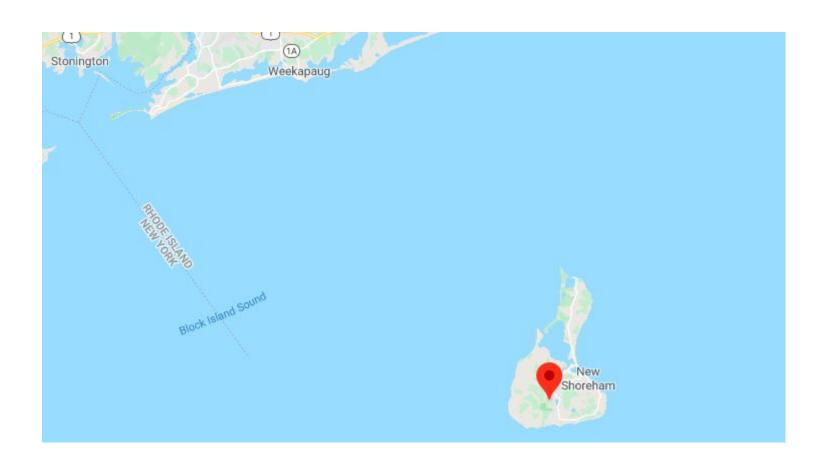
## **Block Island**

Ray Hiller reported that the town marina mooring balls were all full by noon. These are in the Great Salt Pond.

Three Mile Harbor to Block: 17 nm

Watch Hill to Block: 14 nm

Block to Martha's Vineyard: 40 nm



**Rhode Island** 

# **Cape Cod**

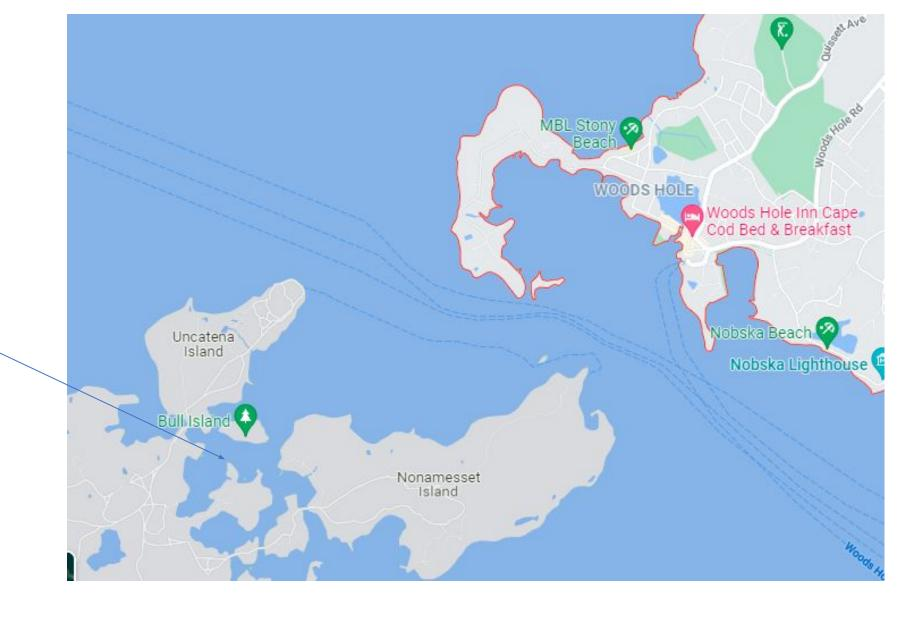


40

# **Cape Cod**

Falmouth / Woods Hole Area

Hadley Harbor provides protected, safe and beautiful anchorage spots.



# **Cape Cod – Hadley Harbor**

Falmouth / Woods Hole Area

Hadley Harbor provides protected, safe and beautiful anchorage spots.

On approaching, pay close attention for the rocks. In fact, when you study the charts for the area, you'll see "Hadley Rks" instead of Hadley Harbor. You can see them as you approach the entrance from Buzzards Bay. As you pass GC11 entering the Wood's Hole Broadway passage, bear to starboard leaving GC11 astern and the rocks to port. As you approach the rocks, you'll see the marked Hadley Harbor channel to the east. You can take that route in also. There are swimmers both inside and outside the harbor so it pays to keep a close eye out.

There are three large Coast Guard moorings inside the harbor, and all other moorings are private. Their owners or guests often leave a dinghy attached to the mooring to let you know they'll be back. There are no other amenities. If you choose to anchor or take a mooring inside, stay clear of the channel used by the private ferry that runs from Woods Hole Harbor to the islands several times a day. Depths range from nine to 15 or 16 feet near the channel. Holding is



A social gathering or two is always expected

generally good and the currents that plague Wood's Hole pass by this lovely spot. Because all but a handful of the Elizabeth Islands are privately-owned and maintained, you cannot go ashore here.

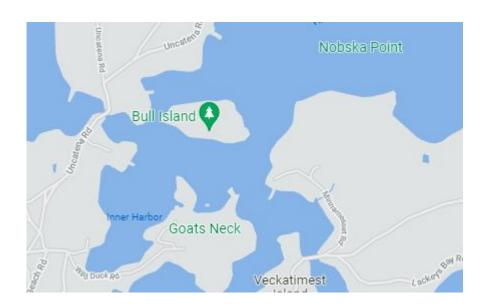
# **Cape Cod**

Falmouth / Woods Hole Area

Bull Island – open to the public.

If you find it too crowded for your liking inside the harbor, turn around and head for the anchorage outside the harbor northeast of Bull Island. Bull Island is open to the public. From either inside or outside the harbor, you can dinghy ashore at Bull Island and hike around the island. Dogs are welcome and a large sign tells you to scoop and flush to the holding tank. When going ashore, you may want to wear socks and long trousers to prevent exposure to deer ticks known to carry Lyme Disease. At high tide, you may have to make your way through knee-deep water but it won't take you longer than half an hour to get around.

Outside the channel farther east off Nonamesset Island lies a decent anchorage, although it shoals up near shore.



# **Falmouth Yacht Club**

## Nothing available for 39 foot or more

## Cape Cod

# Docking

## **FALMOUTH YACHT CLUB - 1946**

P.O. Box 715

Falmouth, MA 02541

(508) 548-3865

CLUBHOUSE - April-January 15th.

290 Clinton Ave.

Falmouth, MA

#### RECIPROCITY

Yes

#### COURTESY

Restaurant/Lounge

#### DOCKAGE FACILITIES

One

Dock space is provided for Active, Intermediate, Legacy, and Honorary members and guests and is limited to a maximum of 45 minutes for power and sailing vessels.

Extended stays and overnights must be registered with the Dock Master or Club Manager.

Visiting Yachtsmen may use the dock Monday through Thursday at the discretion of the Dock Master or the Club Manager. All dock fees are payable at the time of registration or immediately upon docking.

Children age 12 and under must be accompanied by an adult and must wear life jackets at all times in the dock area and on the floats.

# 2020 Docking Fees

Members are allowed 1 overnight stay per year at no charge.

Members: \$80 per night

Visiting Yachtsmen: \$2:50 per foot (\$80 minimum) Non-Reciprocal: \$3.50 per foot (\$90 minimum)

#### House Rules and Attire

- . The upper deck is reserved for FYC members 18 years of age and older.
- Children under 18 must be accompanied by a parent or grandparent.
- . Shoes and shirts must be worn at all times on the upper deck inside and on the outside deck.
- The upper deck restaurant requires members and guests to adhere to the following rules:
- · No tank tops, cut off shorts, pants or tops, appropriate dress is required at all times.
- · After 1700 "Neat and appropriate attire is to be worn at all times".

#### Launch Hours

Launch service is provided for Active, Intermediate, Legacy and Honorary members and guests.

Please hail the Launch Driver on VHF Channel 72.

Mon: 0800 - Sunset Tue: No Service Wed: 0800 - Sunset Thu: 0800 - Sunset Fri: 0800 - Sunset Sat: 0800 - Sunset Sun: 0800 - Sunset

FYC Visitor and Reciprocity Information



# Town Marinas On Dockwa

# Marina

The Town marina consists of 100 slips, the Tide's Bulkhead, the Davis Bulkhead, and 4 slips in Green Pond. We also operate the Commercial Dock in Great Harbor Woods Hole.

#### Restrooms

Private yachtsman only restrooms/showers are available to any boat renting a slip at the town marina. One key per slip/boat will be provided with a \$20 security deposit. Failure to return the key by the last day of your stay will result in loss of your security deposit.

#### July 1 - August 31st

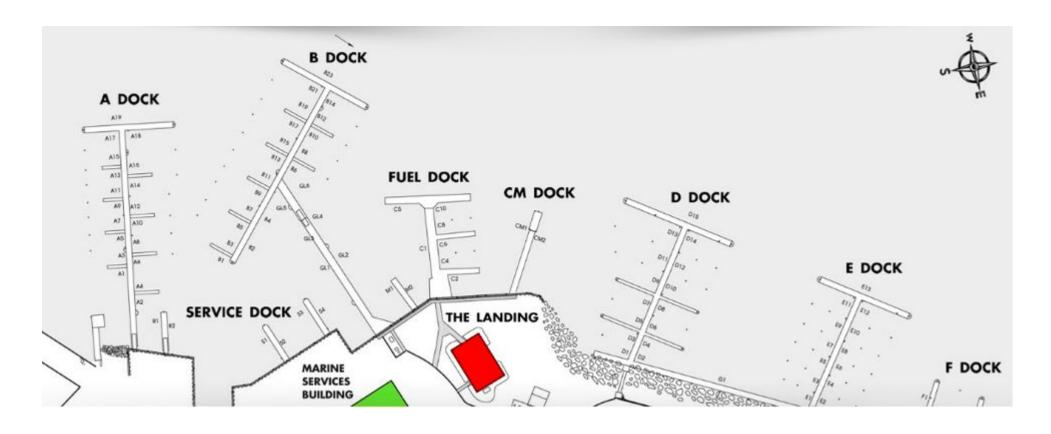
Up to 71'

\$3.00 per foot plus power (minimum charge 30' or \$90.00/night)


\$3.00 per foot / min charge \$90



# **Falmouth**



# Hyannis Port YC



Contact: James, Hyannis Port YC. 508-944-9426, EMS has a mooring reservation 8/13-8/16

Hyannis Port Yacht Club has one guest mooring ball that we rented for \$25 per night. You have launch service from 9:00 a.m. to 6 or 7 pm depending on the day. However, there are NO club services on the waterfront besides the dock. No bathroom, showers or restaurant. The club building is a 10-15 minute walk up the street and very high end. We didn't attempt to walk over and get in.

There is plenty of space to anchor adjacent to the club mooring field.

Special note, the mooring field faces the Kennedy Compound and the Mya, Ted Kennedy's boat was moored there

### HYANNIS PORT YACHT CLUB IS A PRIVATE BOATING CLUB IN HYANNIS PORT, MA.

Located on Nantucket Sound, our mission is to help HPYC members and students experience the joy of being on the water. While a <u>private</u> club – with certain privileges reserved for members only – HPYC offers a wide array of sailing instruction <u>to all</u>, members and non-members alike!

# Harbor Master Town of Barnstable Marinas Harbormaster Brian W. Taylor P 508-790-6273 1189 Phinney's Lane F 508-790-6275 Centerville MA 02632 Email Public Records Request The Town of Barnstable currently operates four public marinas. The Marina at Prince

Cove, Marstons Mills; Bismore Park Marina, Ocean Street Hyannis; Gateway Marina,

Our boats may be longer than the max length handled

# Hyannis

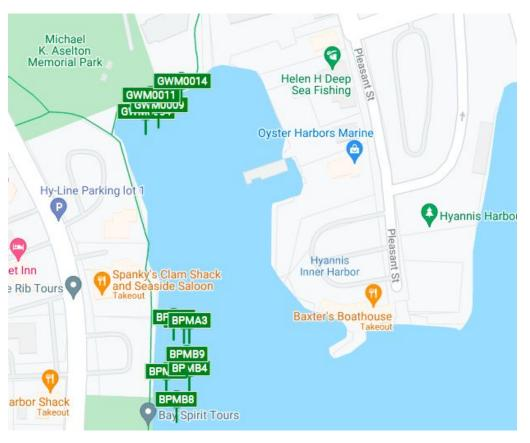
Marina Slip Layout/Maps

Bismore Park Marina North

Bismore Park Marina South

Gateway Marina

Prince Cove Marina



Hyannis; and Barnstable Harbor Marina, Barnstable

## **Hyannis Marina**

Busy and congested with lots of commercial ferry traffic.

Check-in Time: After 12 Noon

Hyannis Marina is central to Martha's Vineyard and Nantucket and has always been a favored yachting destination. With our pristine waters, convenient location and fantastic amenities it is the perfect place for transient dockage.

Our naturally deep harbor will accommodate deep draft vessels and yachts with the channel at 15' MLW and dockside at 14' depth.

Over 36 feet = \$5.75 per foot

#### RESERVATION FORM

Click Here For Reservation

#### **AMENITIES**

- Large Harborside Pool
- Private Pristine Showers
- Spacious Laundry Room
- Courtesy Cars
- High Speed Fueling
- Large Quantity Discounts
- 2 Restaurants Onsite
- Dockside Wifi & TV
- Full Service Repairs
- Large Parts Dept
- Shipping Dept
- Boaters Discount Store
- Can accommodate deep drafts
- Boating Groups Welcome
- Central to the Islands
- Slips Available Up To 200 Feet
- Walking Distance To Town

#### MARINA MAP

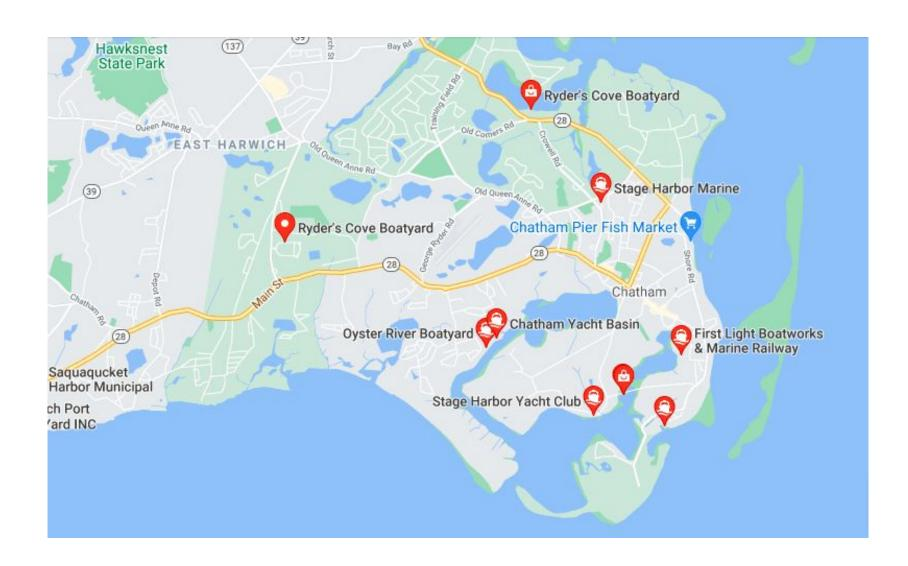


## Dockage:

0'-35' - \$4.00 per foot, per night 36'-59' - \$5.75 per foot, per night 60'-79' - \$6.75 per foot, per night 80'-119' - \$7.75 per foot, per night 120'+ - \$9.00 per foot, per night

Dockside WIFI ~ No charge. Dockside Satellite TV ~ No charge. Rates are subject to change.

# **Chatham – Eastern End of the cape**



Beautiful quiet harbor with access to the town of you dingy up the creek.

Chatham harbor was recently dredged and in the summer of 2021 there was safe passage for boats with 5 to 6 foot draft. Call the harbor master for more information.

## Chatham

## **MONOMOY YACHT CLUB - 1937**

P.O. Box 175

Chatham, MA 02633

(508) 945-3766

CLUBHOUSE - All Year

Stage Harbor

Chatham, MA

#### RECIPROCITY

Yes

#### COURTESY

Clubhouse

#### DOCKAGE FACILITIES

One

## **Dock & Moorings**

The Club maintains two moorings in Stage Harbor for Club members and visiting guests. Each is attached to a 4,000 pound block. The fee schedule is available from the Dock and Mooring Committee.

MYC #1 @ 041°39.90N - 069°57.83W MYC #2 @ 041°39.83N - 069°57.87W

The rules governing use of the moorings are:

- All requests must be made in advance to Peter Gruol, Dock & Moorings Chairman, 617-571-4830 (no text) or <u>pgruol@aol.com</u> for a specific period, not to exceed 14 days.
- If an extension of time is desired, notify Peter Gruol in advance, and he will approve a continuation if possible. Mooring requests for longer than 14 days, will also require a Chatham Harbor Waterways Permit, available from the Chatham Harbor Master, 508 945 5185.
- The fee for the use of a club mooring is \$50.00 per night. Click for the <u>Temporary Mooring Request Form</u>.

The channel was dredged in 2021 and we had excellent access to Stage Harbor, a beautiful spot. If you take your dingy under the bridge and up into the pond, you can tie up at the Chatham town dock and walk into town for dinner and shopping.

The Yacht Club is a space for club gathering but provides no bar, restaurant or services.

Visitors from Reciprocal Yacht Clubs, as identified in the Register of American Yacht Clubs, may use the MYC Dinghy Dock with permission from a member of the Dock and Mooring Committee for the duration shown on their Mooring Request form.

# **Cape Cod- Mid Cape – West Dennis**

### WEST DENNIS YACHT CLUB - 1959

No due to cost

Box 422

West Dennis, MA 02670

(508) 398-9757

CLUBHOUSE - All Year

259 Loring Avenue

West Dennis, MA

#### RECIPROCITY

Restricted

#### COURTESY

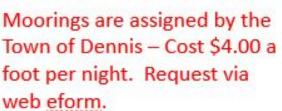
Lounge

#### DOCKAGE FACILITIES

None

Can I get a slip?

foot per night. Request via



#### RATE SCHEDULE

Dennis-Yarmouth Regional High School

Ambassador Inn & Suite

West Dennis Light

OCTOBER 1 - MAY 31: \$2 / foot / night JUNE 1 - SEPTEMBER 30: \$4 / foot / night

#### TOWN OF DENNIS SESUIT MUNICIPAL MARINA TERMS AND CONDITIONS (CLICK HERE TO REVIEW)

By clicking this box, I acknowledge that I have read, understand and agree to the terms and conditions in the above "TOWN OF DENNIS SESUIT MUNICIPAL MARINA TERMS AND CONDITIONS" section: \*

There is a waiting list for slips at the WDYC. Moorings are assigned by the Town of Dennis and may be available.

The West Dennis Yacht Club (WDYC) is a social community club offering fun for the whole family. Members enjoy the club's friendly and casual environment, friendships, camaraderie and a robust entertainment calendar with social events for adults and families alike.



Ocean State Job Lot

**DENNIS PORT** 

Pelham I

#### **Town of West Dennis**

#### **Sesuit Harbor Marina**

508-385-5555

Cameron returned my call

They have 1 mooring ball for transients and the rest are slips.

Must use online form and specify that we have two boats. Can't forecast availability now, but they can try and out us in.

\$4.00 per foot plus charge for power

### Sesuit Harbor - Northside Marina

508-385-3936

120 slips\$3.00 per foot per night

No mooring balls

Marion spoke to Toni (female)

We are on the waitlist for 2 slips Call her closer to arrival time

## Cape Cod

## ORLEANS YACHT CLUB - 1947 NO!

P.O. Box 145

Orleans, MA 02653

(508) 255-9091

CLUBHOUSE - All Year

39 Cove Road

Orleans, MA

#### RECIPROCITY

Yes

#### COURTESY

Lounge

#### DOCKAGE FACILITIES

None

## Members of other Yacht Clubs wishing to visit the OYC:

Visiting yacht club members may participate in our weekly Friday Night Cocktail parties (5:30-7:30) or in our weekday summer lunches (June-August) or Wednesday evening picnics (June-September) or Wednesday Night dinners (October-May). Reservations for dinner are required in advance. Reciprocity is NOT available for moorings, dock space or allow rental /private use of the building.

Visiting yacht club members must provide a letter of introduction to the OYC Office a minimum of one week in advance including names of visiting members and expected time of visit. A new letter would need to be provided for each visit.

Visiting members would check in upon arrival at the greeters' desk or with the Bar Manager and will receive a name tag for their visit.

All financial transactions will be the responsibility of the visiting member - the OYC will not bill their home Club.



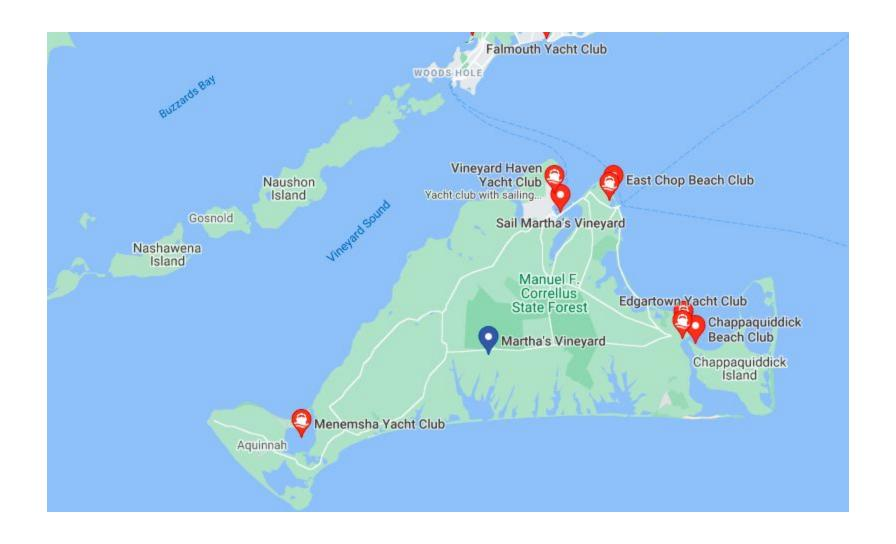


P.O. Box 145 39 Cove Road Orleans, MA 02653



© 2021 - OYC

# Martha's Vineyard



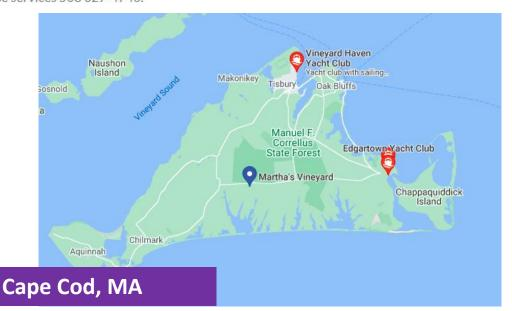


# Visiting Yachtsman

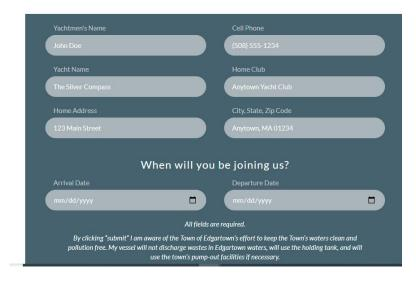
The Edgartown Yacht Club is pleased to welcome yachtsmen from sister clubs which belong to U.S. Sailing and to offer them the use of the Club's facilities.

This courtesy is available for a maximum of three days per year, and only for those yachtsmen who cruise into Edgartown on board their yachts.

If visitors arrive on Island via public transport, a letter of introduction must be sent in advance of their visit. The Club regrets that it does not offer dockage, moorings or showers. Please contact the Edgartown Harbormaster for these services 508 627-4746.



## Form on website to request space





# **Long Island - Eastern North Shore**

**Northport Yacht Club** 

631-261-7633 / Hail on 68 Mooring balls available.

Centerpoint Yacht Club - elegant, pool, shower building, beautiful bar and porch Monitors channel 71. Members have priority Port Jefferson Yacht Club

1 Pass Way

PO Box 138 (For all mail and written

correspondence)

Port Jefferson, NY 11777

Mount Sinai Yacht Club Just east of Port Jeff. Quiet spot, beach access. Our 39.3 had to take a slip. Larger boats will not be

Nice outside dining. Rockin Fish in town is for dining. Clubhouse: 631-473-9650 put on mooring balls. good. Dockmaster: 631-473-9890 or VHF 68 631 473 2993 Gardiners Wading River Port Jeffers ampton Bays (112) (25A) Medford St James (25) (347) Centereach

Shelter Island Yacht Club